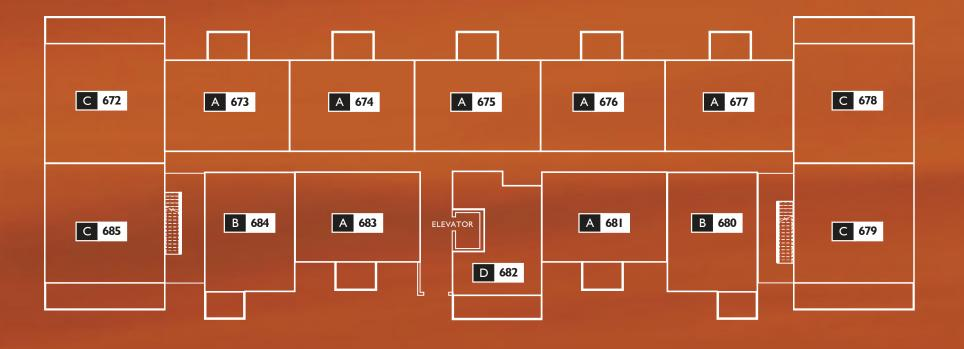


SITE MAP BUILDING 5000 LEVEL I





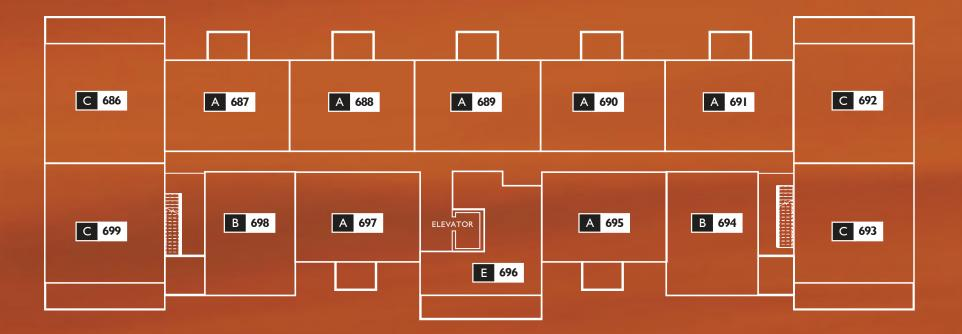
LEGAL UNIT

T FLOOR PLAN

THE DEVELOPER AND BUILDER RESERVE THE RIGHT TO MAKE MODIFICATIONS AND CHANGES TO THE BUILDING, ANY UNIT, PARKING AREA AND STORAGE AREA DESIGN, SPECIFICATIONS, FEATURES AND FLOOR PLANS IN ORDER TO MAINTAIN THE HIGH STANDARDS OF THIS DEVELOPMENT OR TO COMPLY WITH MUNICIPAL REQUIREMENTS. THE SQUARE POOTAGE AND ROOM DIMENSIONS ARE BASED ON ARCHITECTURAL DRAWINGS AND MEASUREMENTS. THE LOCATION OF UTILITIES MAY NOT BE ACCURATELY DEPICTED HERRICI, SUBJECT STANDARD FURNISHING SIZES AND ARE BASED ON ARCHITECTURAL DRAWINGS AND MEASUREMENTS. THE LOCATION OF UTILITIES MAY NOT BE ACCURATELY DEPICTED HERRICI BAYOUTS DEPICT STANDARD FURNISHING SIZES AND DIMENSIONS AND MEASUREMENTS. THE LOCATION OF UTILITIES MAY NOT BE ACCURATELY DEPICTED HERRICI BAYOUTS DEPICT STANDARD FURNISHING SIZES AND AND DIMENSIONS AND MEASUREMENTS. THE LOCATION OF UTILITIES MAY NOT BE ACCURATELY DEPICTED HERRICI BAYOUTS DEPICTS STANDARD FURNISHING SIZES AND ARE DRESS ON DARCHTECTURAL DRAWINGS AND MEASUREMENTS. THE LOCATION OF UTILITIES MAY NOT BE ACCURATELY DEPICTED HERRICI BAYOUTS DEPICTS DIRED FURNISHING SIZES AND ARCHTECHTER DRESS AND ARCHTECTURAL DRAWINGS AND MEASUREMENTS. THE LOCATION OF UTILITIES MAY NOT BE ACCURATELY DEPICTED HERRICI BAYOUTS DEPICTS DIRED FURNISHING SIZES AND DRESS AND ONES AND SIZES AND ARCHTECTURAL DRAWINGS AND MEASUREMENTS. THE LOCATION OF UTILITIES MAY PLANS INVEX.



SITE MAP BUILDING 5000 LEVEL 2





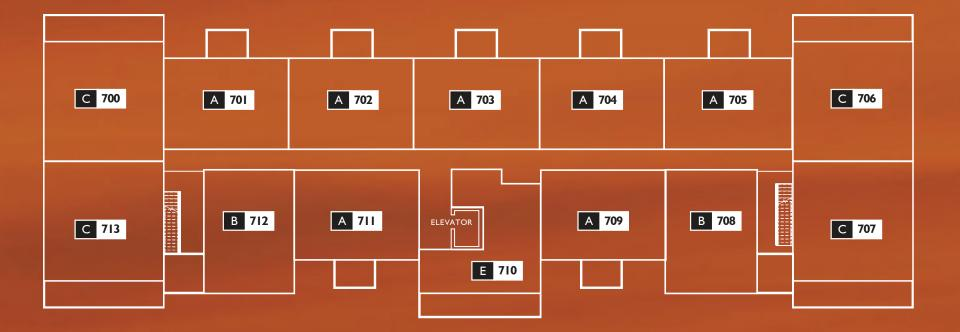
LEGAL UNIT

T FLOOR PLAN

THE DEVELOPER AND BUILDER RESERVE THE RIGHT TO MAKE MODIFICATIONS AND CHANGES TO THE BUILDING, ANY UNIT, PARKING AREA AND STORAGE AREA DESIGN, SPECIFICATIONS, FEATURES AND FLOOR PLANS IN ORDER TO MAINTAIN THE HIGH STANDARDS OF THIS DEVELOPMENT OR TO COMPLY WITH MUNICIPAL REQUIREMENTS. THE SQUARE POOTAGE AND ROOM DIMENSIONS ARE BASED ON ARCHITECTURAL DRAWINGS AND MEASUREMENTS. THE LOCATION OF UTILITIES MAY NOT BE ACCURATELY DEPICTED HERRICI, SUBJECT STANDARD FURNISHING SIZES AND ARE BASED ON ARCHITECTURAL DRAWINGS AND MEASUREMENTS. THE LOCATION OF UTILITIES MAY NOT BE ACCURATELY DEPICTED HERRICI BAYOUTS DEPICT STANDARD FURNISHING SIZES AND DIMENSIONS AND MEASUREMENTS. THE LOCATION OF UTILITIES MAY NOT BE ACCURATELY DEPICTED HERRICI BAYOUTS DEPICT STANDARD FURNISHING SIZES AND AND DIMENSIONS AND MEASUREMENTS. THE LOCATION OF UTILITIES MAY NOT BE ACCURATELY DEPICTED HERRICI BAYOUTS DEPICTS STANDARD FURNISHING SIZES AND ARE DRESS ON DARCHTECTURAL DRAWINGS AND MEASUREMENTS. THE LOCATION OF UTILITIES MAY NOT BE ACCURATELY DEPICTED HERRICI BAYOUTS DEPICTS DIRED FURNISHING SIZES AND ARCHTECHTER DRESS AND ARCHTECTURAL DRAWINGS AND MEASUREMENTS. THE LOCATION OF UTILITIES MAY NOT BE ACCURATELY DEPICTED HERRICI BAYOUTS DEPICTS DIRED FURNISHING SIZES AND DRESS AND ONES AND SIZES AND ARCHTECTURAL DRAWINGS AND MEASUREMENTS. THE LOCATION OF UTILITIES MAY PLANS INVEX.



SITE MAP BUILDING 5000 LEVEL 3





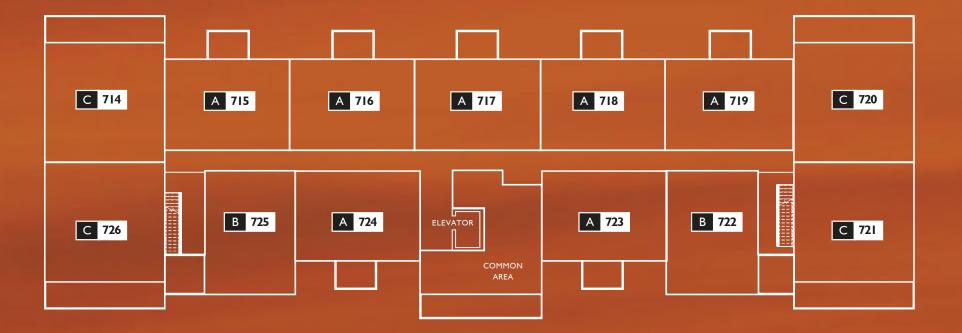
LEGAL UNIT

T FLOOR PLAN

THE DEVELOPER AND BUILDER RESERVE THE RIGHT TO MAKE MODIFICATIONS AND CHANGES TO THE BUILDING, ANY UNIT, PARKING AREA AND STORAGE AREA DESIGN, SPECIFICATIONS, FEATURES AND FLOOR PLANS IN ORDER TO MAINTAIN THE HIGH STANDARDS OF THIS DEVELOPMENT OR TO COMPLY WITH MUNICIPAL REQUIREMENTS. THE SQUARE POOTAGE AND ROOM DIMENSIONS ARE BASED ON ARCHITECTURAL DRAWINGS AND MEASUREMENTS. THE LOCATION OF UTILITIES MAY NOT BE ACCURATELY DEPICTED HERRICI, SUBJECT STANDARD FURNISHING SIZES AND ARE BASED ON ARCHITECTURAL DRAWINGS AND MEASUREMENTS. THE LOCATION OF UTILITIES MAY NOT BE ACCURATELY DEPICTED HERRICI BAYOUTS DEPICT STANDARD FURNISHING SIZES AND DIMENSIONS AND MEASUREMENTS. THE LOCATION OF UTILITIES MAY NOT BE ACCURATELY DEPICTED HERRICI BAYOUTS DEPICT STANDARD FURNISHING SIZES AND AND DIMENSIONS AND MEASUREMENTS. THE LOCATION OF UTILITIES MAY NOT BE ACCURATELY DEPICTED HERRICI BAYOUTS DEPICTS STANDARD FURNISHING SIZES AND ARE DRESS ON DARCHTECTURAL DRAWINGS AND MEASUREMENTS. THE LOCATION OF UTILITIES MAY NOT BE ACCURATELY DEPICTED HERRICI BAYOUTS DEPICTS DIRED FURNISHING SIZES AND ARCHTECHTER DRESS AND ARCHTECTURAL DRAWINGS AND MEASUREMENTS. THE LOCATION OF UTILITIES MAY NOT BE ACCURATELY DEPICTED HERRICI BAYOUTS DEPICTS DIRED FURNISHING SIZES AND DRESS AND ONES AND SIZES AND ARCHTECTURAL DRAWINGS AND MEASUREMENTS. THE LOCATION OF UTILITIES MAY PLANS INVEX.



SITE MAP BUILDING 5000 LEVEL 4







T FLOOR PLAN

THE DEVELOPER AND BUILDER RESERVE THE RIGHT TO MAKE MODIFICATIONS AND CHANGES TO THE BUILDING, ANY UNIT, PARKING AREA AND STORAGE AREA DESIGN, SPECIFICATIONS, FEATURES AND FLOOR PLANS IN ORDER TO MAINTAIN THE HIGH STANDARDS OF THIS DEVELOPMENT OR TO COMPLY WITH MUNICIPAL REQUIREMENTS. THE SQUARE POOTAGE AND ROOM DIMENSIONS ARE BASED ON ARCHITECTURAL DRAWINGS AND MEASUREMENTS. THE LOCATION OF UTILITIES MAY NOT BE ACCURATELY DEPICTED HERRICI, SUBJECT STANDARD FURNISHING SIZES AND ARE BASED ON ARCHITECTURAL DRAWINGS AND MEASUREMENTS. THE LOCATION OF UTILITIES MAY NOT BE ACCURATELY DEPICTED HERRICI BAYOUTS DEPICT STANDARD FURNISHING SIZES AND DIMENSIONS AND MEASUREMENTS. THE LOCATION OF UTILITIES MAY NOT BE ACCURATELY DEPICTED HERRICI BAYOUTS DEPICT STANDARD FURNISHING SIZES AND AND DIMENSIONS AND MEASUREMENTS. THE LOCATION OF UTILITIES MAY NOT BE ACCURATELY DEPICTED HERRICI BAYOUTS DEPICTS STANDARD FURNISHING SIZES AND ARE BASED ON ARCHITECTURAL DRAWINGS AND MEASUREMENTS. THE LOCATION OF UTILITIES MAY NOT BE ACCURATELY DEPICTED HERRICI BAYOUTS DEPICTS DIRED HERRICI BAYOUTS DEPICTS DIRED HERRICI BAYOUTS DEPICTED HERRICI BAYOUTS DEPICTED HERRICI BAYOUTS DEPICTS AND DIRESTAND DIVENSIONS AND Y AREY FROM THE PRICHASE CONTRACT WILL PREVAIL